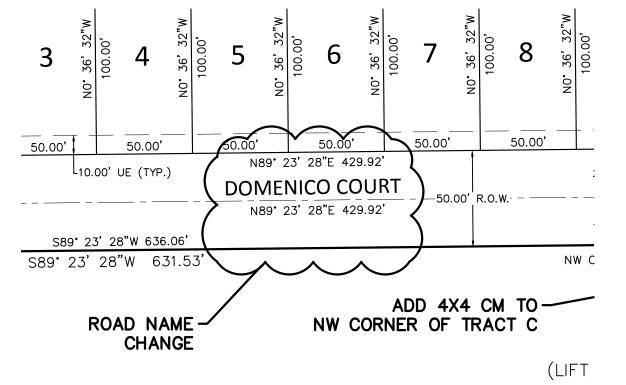
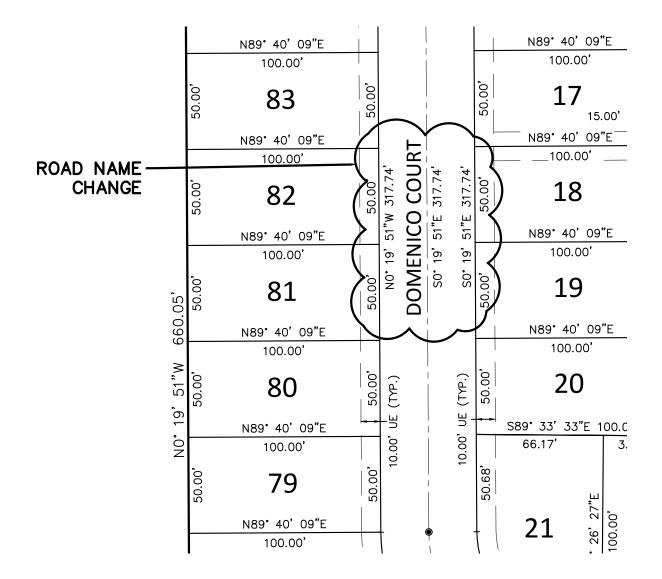
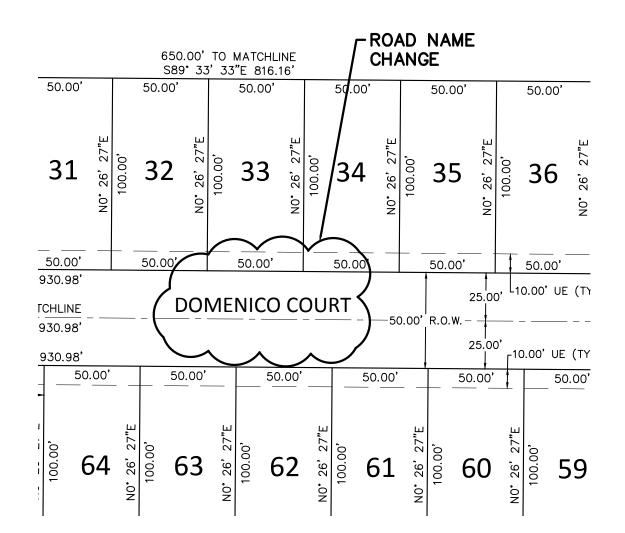


## SHEET 1 OF 3 SOUTHGATE OF LAKE COUNTY DEDICATION ROAD NAME CHANGE KNOW ALL MEN BY THESE PRESENTS, THAT THE CORPORATION NAMED BELOW, BEING THE OWNER IN FEE SIMPLE OF THE AND'S DESCRIBED IN THE FOREGOING CAPTION TO THIS PLAT, HEREBY DEDICATES SAID LANDS AND PLAT FOR THE USES AND PURPOSED THEREIN EXPRESSED, INCLUDING THE PLAT NOTES. UNLESS OTHERWISE INDICATED IN THE PLAT NOTES, ALL UTILITY EASEMENTS (U.E.) AND DRAINAGE EASEMENTS (D.E.) CREATED BY THIS PLAT ARE DEDICATED TO THE CITY OF GROVELAND FOR THEIR INTENDED PURPOSES. TRACT C (LIFT STATON) AND DEMENICO COURT IS ALSO HEREBY DEDICATED TO THE CITY OF GROVELAND. OWNERSHIP OF TRACT C (LIFT STATION) AND DOMENICO COURT AND ANY IMPROVEMENTS THEREON VEST UPON APPROVAL OF THIS ALAT BY THE CITY OF GROVELAND. THE RECORDING OF THIS PLAT IN THE PUB**U**C RECORDS OF LAKE COUNTY, FLORIDA SHALL ACT AS A CONVEYANCE TO THE CITY OF GROVELAND. NO FURTHER INSTRUMENT SHALL BE NECESSARY TO VEST FEE SUMPLE JTH 165' OF THE NORTHEAST 1/4 OF THE TITLE IN TRACT C (LIFT STATION) AND DOMENICO COURT IN THE CITY OF GROVELAND. I, RANGE 25 EAST, AS BEING N89°45'41"E. NO EXSEMENT DEPICTED ON THE PLAT, OR DESCRIBED IN THE PLAT NOTES, IS EAST ZONE NAD 83(09). DEDICATED TO THE PUBLIC UNLESS SPECIFICALLY STATED OTHERWISE IN THE PLAT NOTES. 2 NON RADIAL IN WITNESS WHEREOF, HAS CAUSED THESE PRESENT TO BE SIGNED AND ATTESTED TO **ANDATORY HOMEOWNERS ASSOCIATION** BY THE MANAGING MEMBER NAMED BELOW THIS DAY OF . 2016. SSOCIATION, INC., A FLORIDA "), REQUIRING THE PAYMENT OF FEES SOUTHGATE OF LAKE COUNTY, LLC, A FLORIDA LIMITED LIABILITY COMPANY E OF THE OWNERS OF THE LOTS DEPICTED **301 SAMPEY ROAD** RESULT IN THE ATTACHMENT OF A LIEN GROVELAND. FL 34736 **YAY SUCH FEES OR ASSESSMENTS BY THE** 352-429-9507

JURE OF SAID PROPERTY.







TRACT A (PERPETUAL OPEN SPACE)